

# MHP is a quasi-public state agency started in 1985 MISSION: Use private investment to bring more affordable housing to Massachusetts

#### What MHP does

- Community Assistance team
- Permanent financing for affordable rental housing
- ONE Mortgage program
- Data & research to support policy efforts

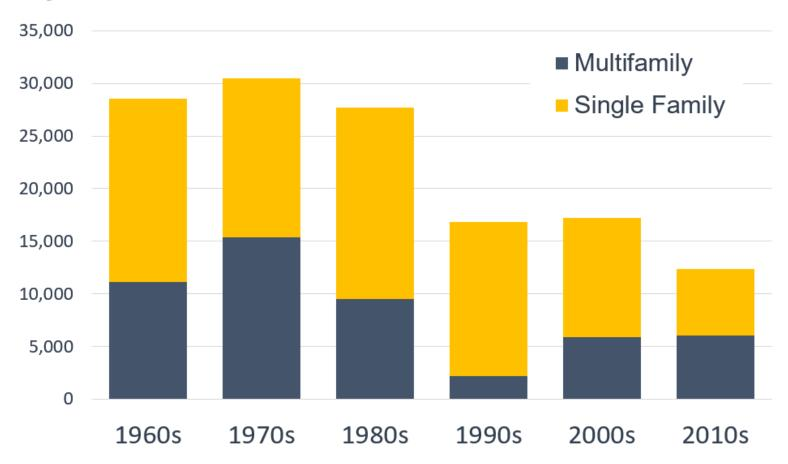
### MHP Center for Housing Data

# Collect, analyze and share information to drive better conversations around housing policy

#### We are allowing less housing

#### **Average annual housing permits**

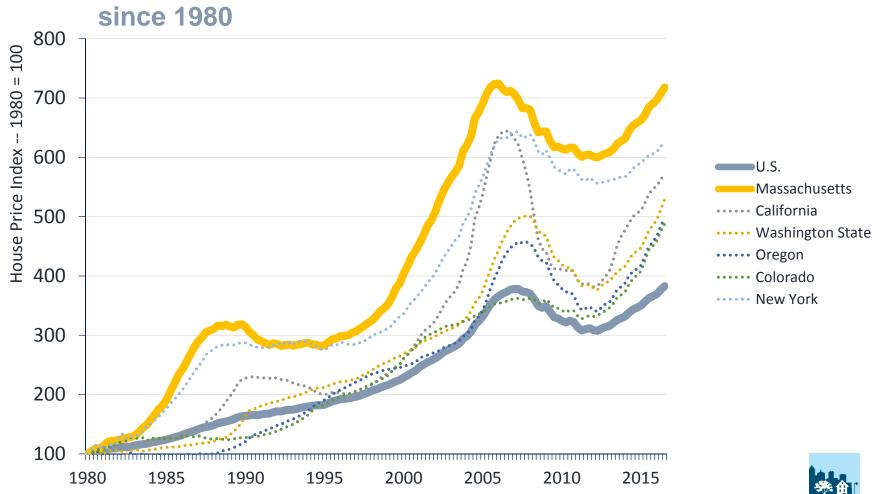
by decade in Massachusetts





#### Home prices have surged

#### Change in home price index

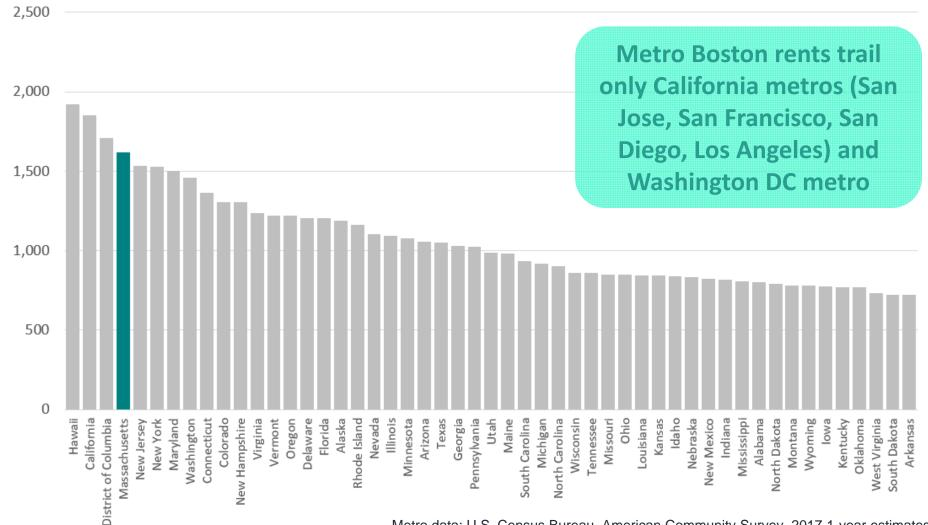


#### Rents are high



#### Median two-bedroom rent by state

October 2018

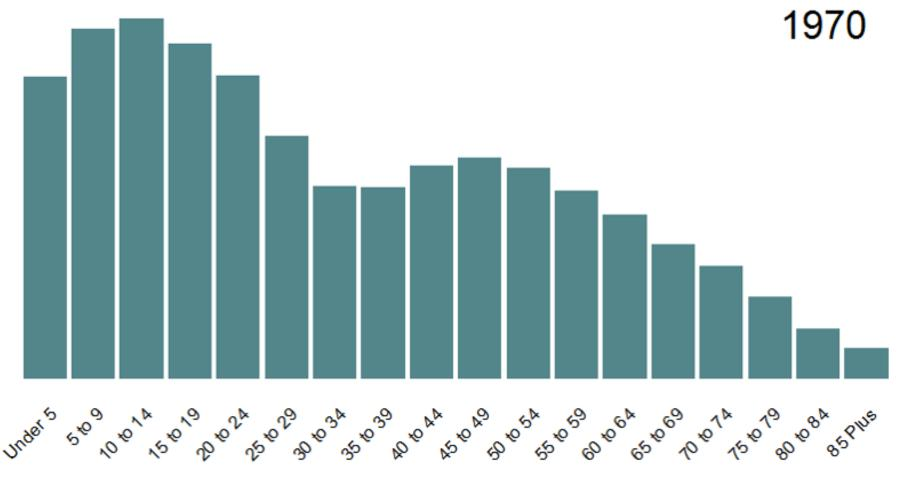


Metro data: U.S. Census Bureau, American Community Survey, 2017 1-year estimates State Data: apartmentlist.com, National Rent Report

#### Silver tsunami



Massachusetts population by age cohort by year: 1970 to 2016

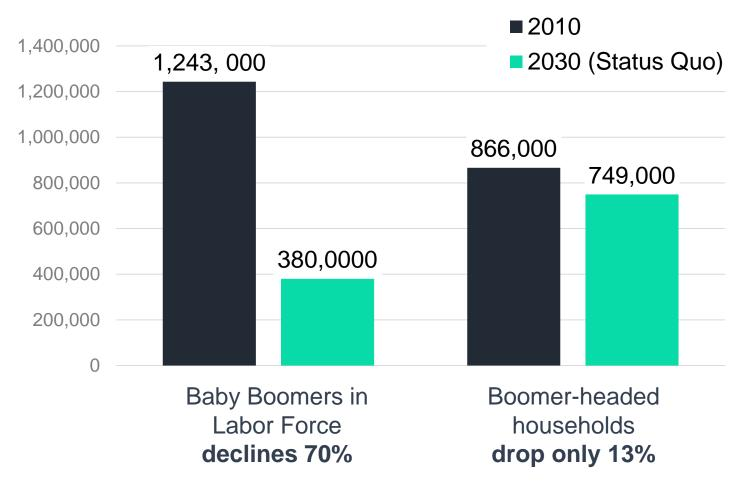


Data source: U.S. Census Bureau, Population Estimates Program

#### Leaving the workforce, but not the region

#### **Baby Boomer Workers and Households**

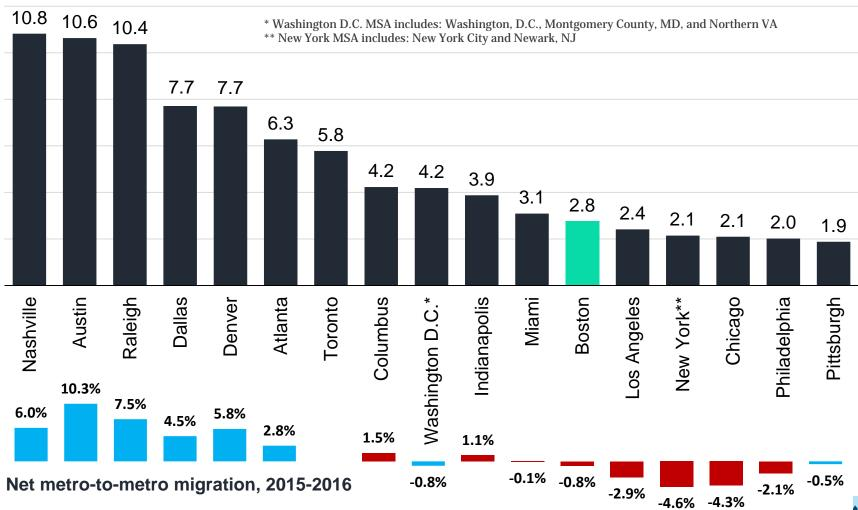
2010 - 2030, Metro Boston



Data Source: MAPC population and labor force predictions for Greater Boston

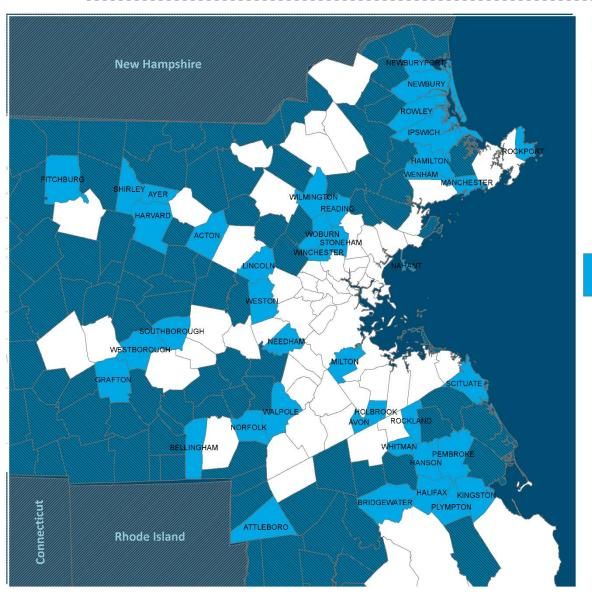
#### Other metros are producing more

#### Housing permits per thousand residents, metro competitors 2016





## Housing production not always aligned with regional transit investments



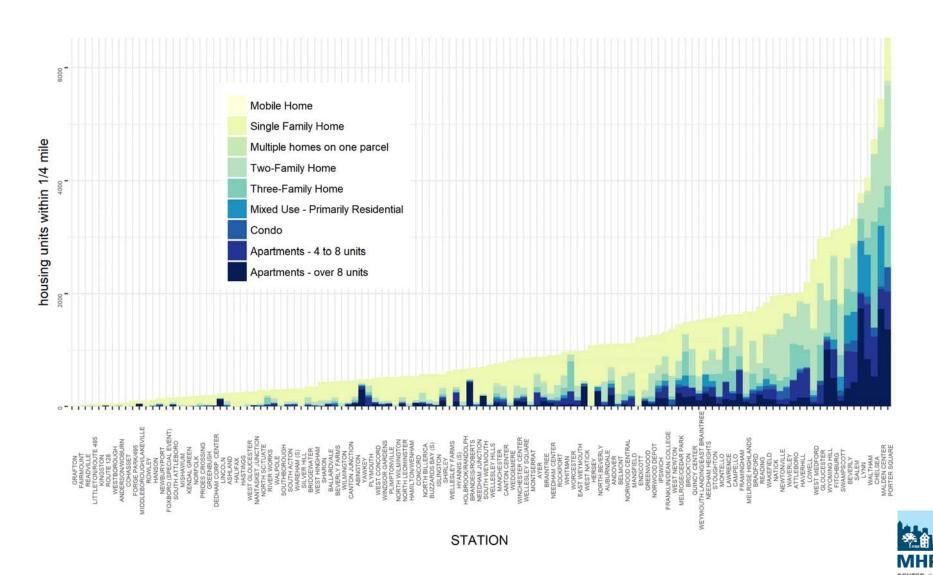
Fixed rail access and multifamily units permitted 2007-2016

< 100 multifamily permits < 50% multifamily stock



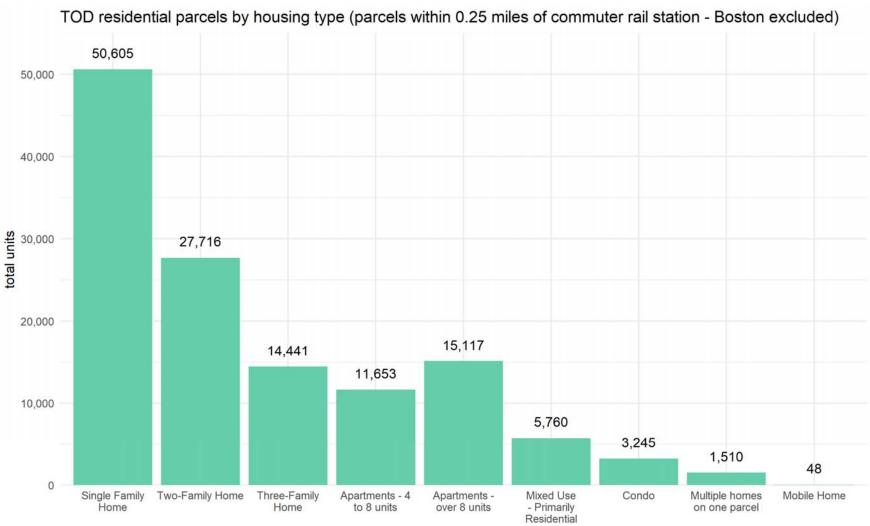
Data Source: U.S. Census Bureau, Building Permit Survey, 2007-2016

# Density of housing varies dramatically across the commuter rail system

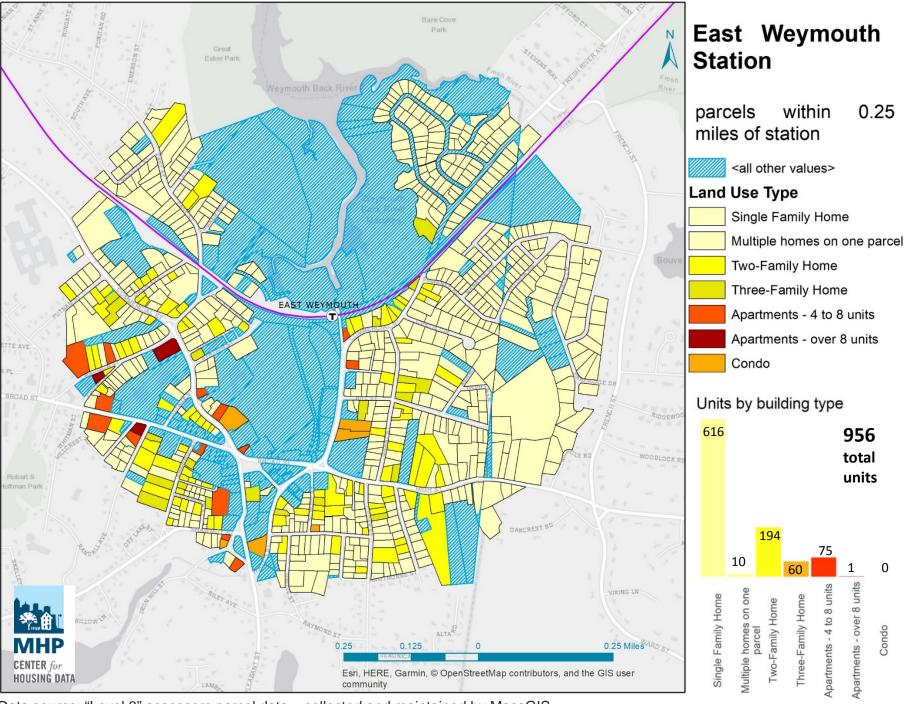


HOUSING DATA

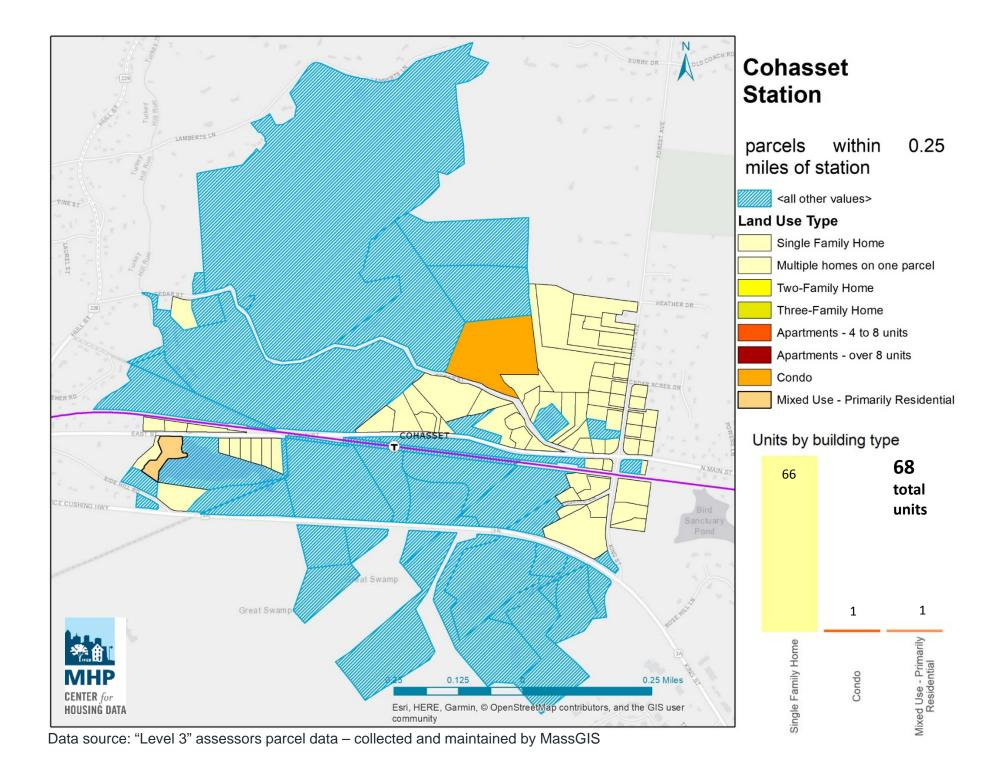
#### Single family homes near transit are common



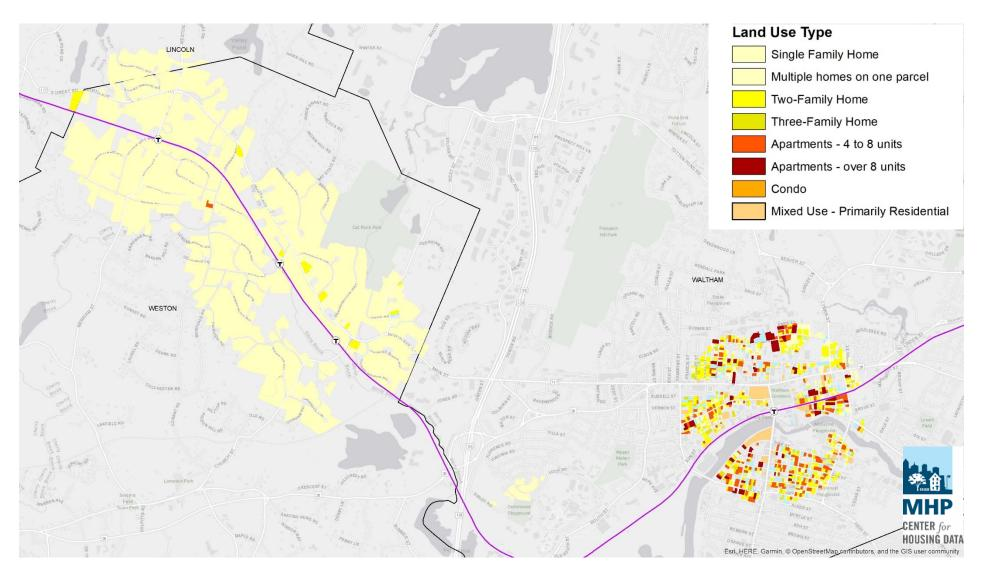




Data source: "Level 3" assessors parcel data - collected and maintained by MassGIS



#### Waltham station area v. Weston



Data source: "Level 3" assessors parcel data - collected and maintained by MassGIS

#### Connect

Callie Clark, Co-Director

Center for Housing Data <a href="mailto:cclark@mhp.net">cclark@mhp.net</a>

**Tom Hopper, Co-Director** 

Center for Housing Data <a href="mailto:thopper@mhp.net">thopper@mhp.net</a>

http://www.mhp.net/data

@mhpdata

@mhphousing



