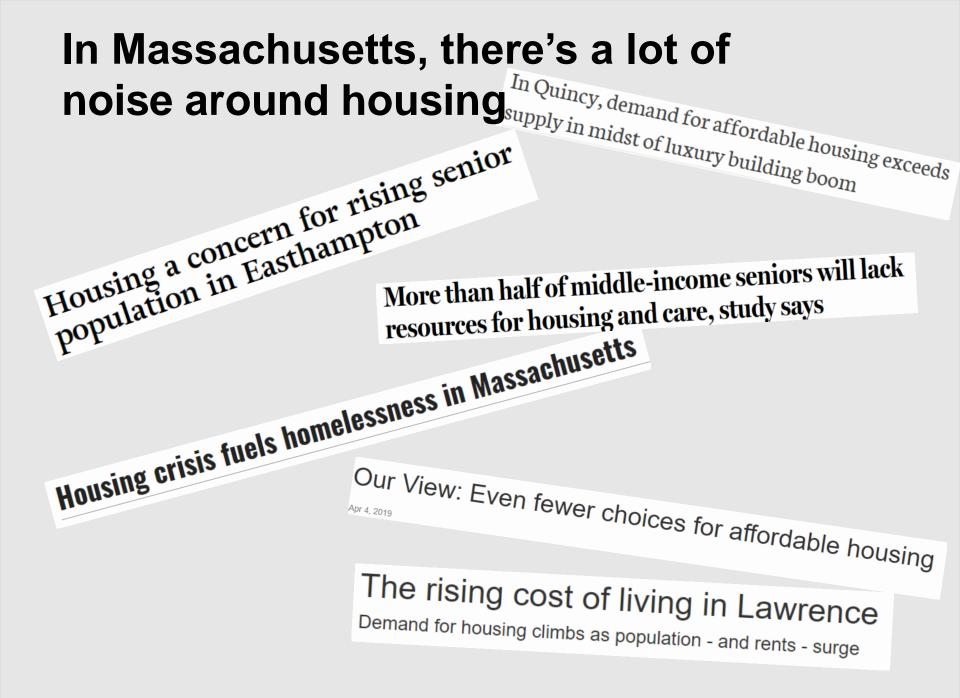
Get your facts straight

CPA + community housing May 10, 2019

MHP Center for Housing Data

Collect, analyze and share information to drive better conversations around housing policy





tips for using data to have conversations about housing













Understand how your town has changed, how it is likely to change in the future, and use that information proactively.

How will housing be a part of your plan?





Know the facts







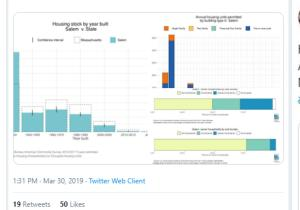


Turning data into action What's your housing story?

A few examples:



Most @CityofSalemMA housing built before 1950. Not enough new housing built in last decade.50% of renters+25% of owners struggling w/housing costs. All contributing to need for new housing (market rate+affordable) and why we need to pass @MassGovernor's Housing Choice Bill asap.



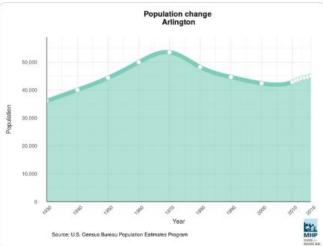
Sean Tierney @SeanFromCambMA · Apr 9

Arlington can't build new housing because it will cause gentrification? But it already happened. In 1990 ~42% of residents had a bachelors degree. Today it's about 75%. At the same time, town population declined from 1990-2010 by 2,000 people and has only recently seen an uptick.



Sean Tierney @SeanFromCambMA

Here is the Arlington population chart from @mhpdata. Also Shout out to @Harvard_JCHS for their Neighborhood Change tool: jchs.harvard.edu/researchareas...

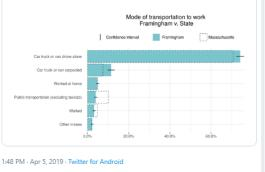


Chris Kluchman @ChrisKluchman

#HousingChoice capital grant to Framingham is helping the City improve stormwater drainage in the downtown near the commuter rail station. #TOD @Framingham_MA

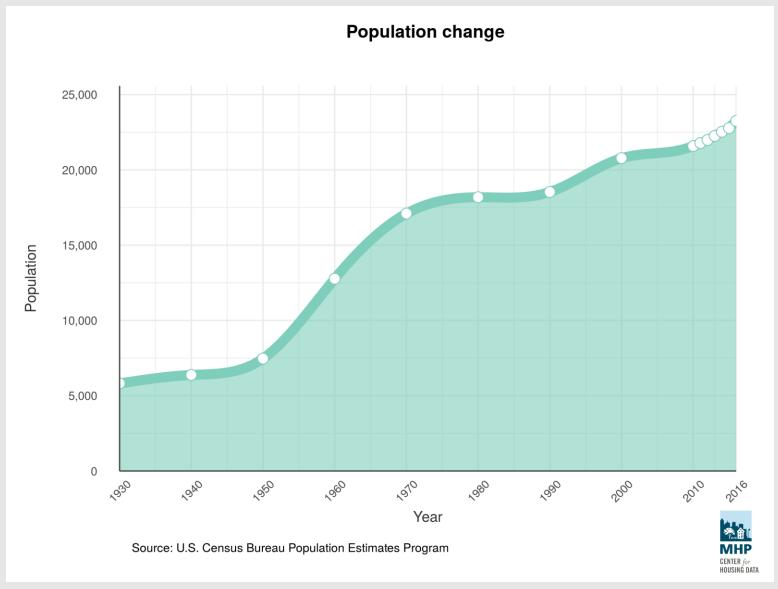
🕁 MHP Data @mhpdata - Apr 5

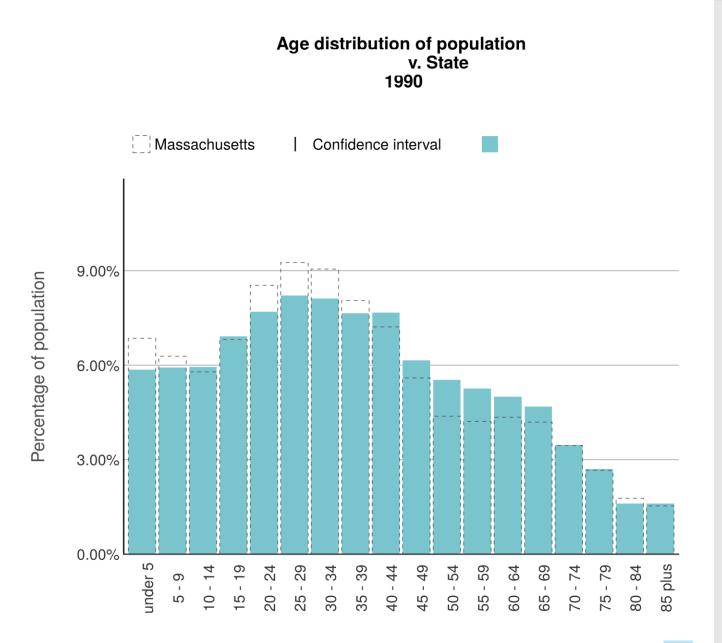
In #Framingham, where over 70% of residents drive alone to work, the new 24-unit Amsden Apartments emphasize proximity to commuter rail, #HousingRecap #DataTown tinyuri.com/\$0976no6 @metrowestdaily @JimHaddadin



3 Retweets 9 Likes

Welcome to MysteryTown, MA

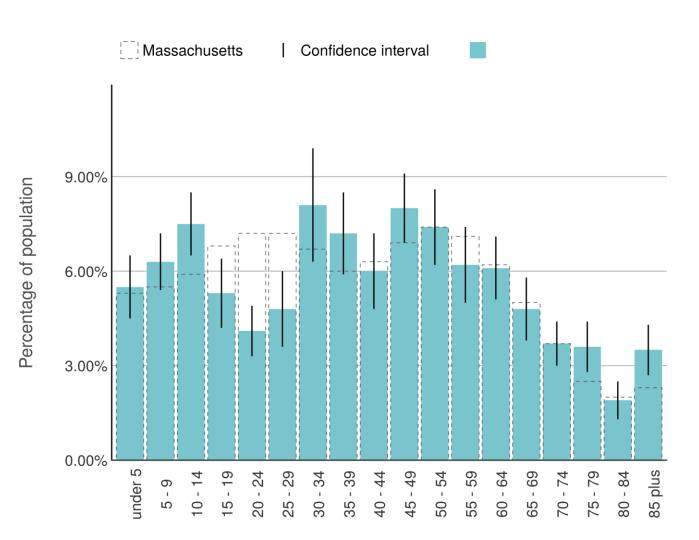




Source: U.S. Census Bureau: Decennial Census 1990-2010 & American Community Survey, 2013-2017 5-year estimates.Table S0101: Age and Sex

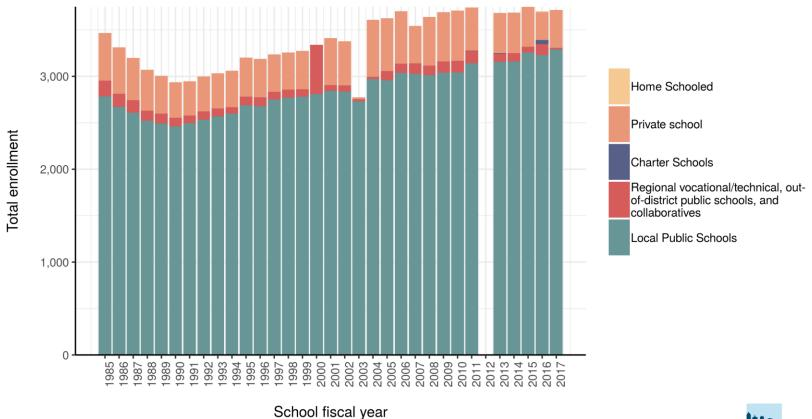


Age distribution of population v. State 2013-2017 ACS



Source: U.S. Census Bureau: Decennial Census 1990-2010 & American Community Survey, 2013-2017 5-year estimates.Table S0101: Age and Sex

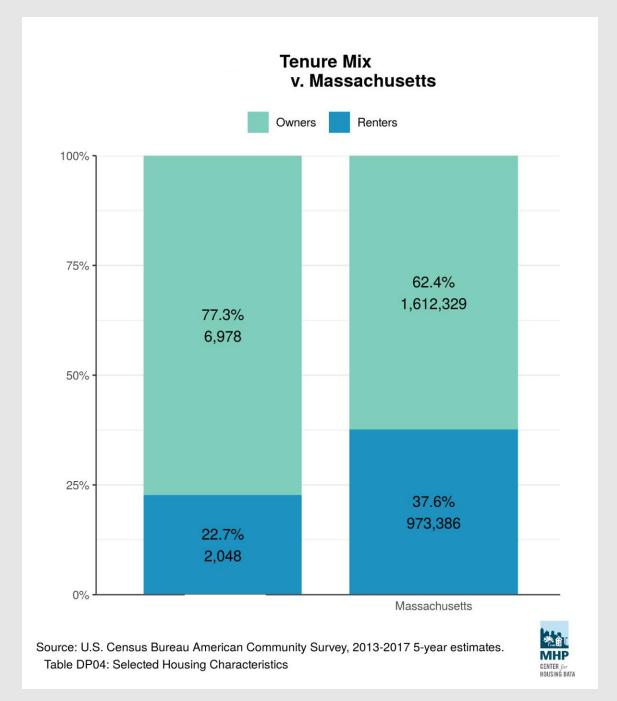


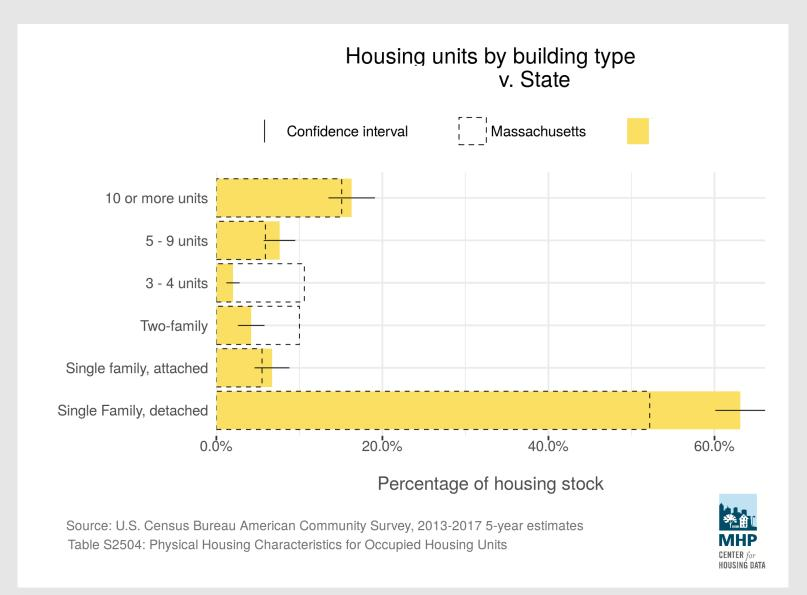


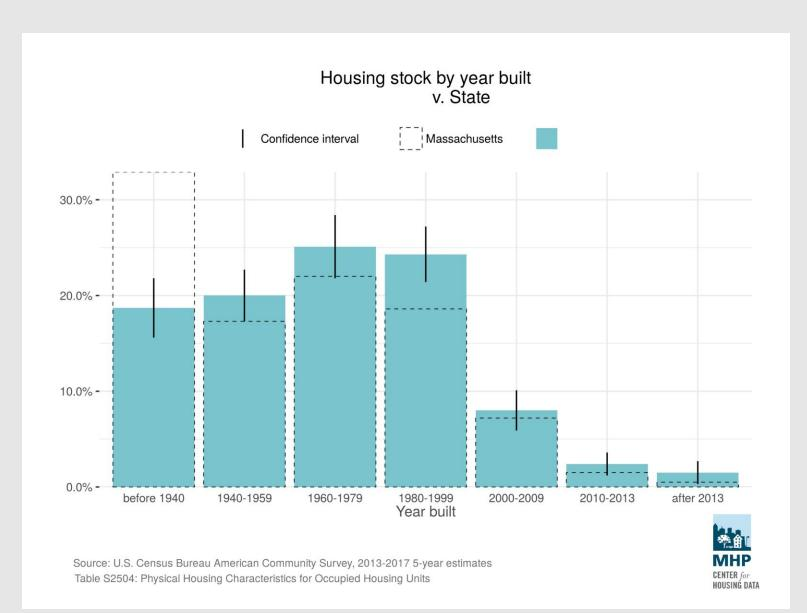
School aged children by enrollment type

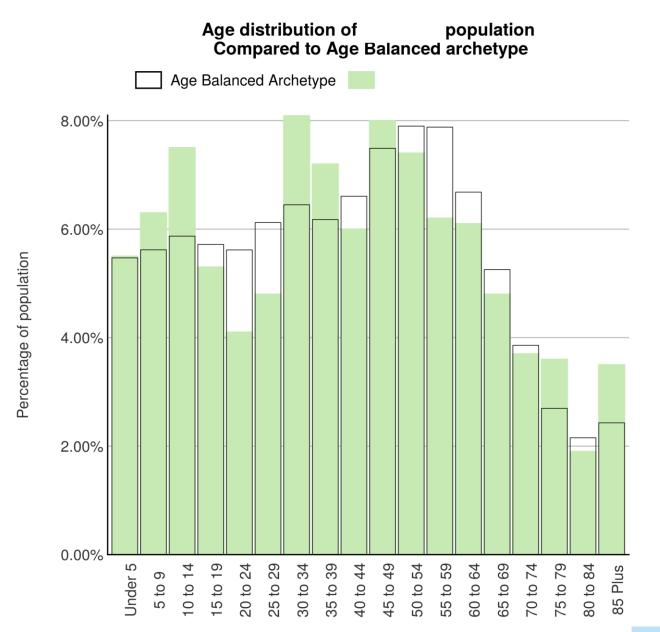
Source: Massachusetts Department of Elementary and Secondary Education











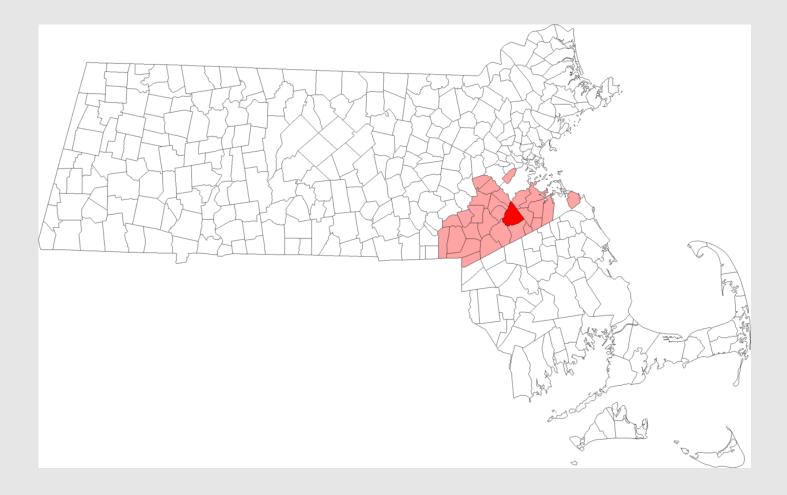
Source: U.S. Census Bureau American Community Survey, 2013-2017 5-year estimates. Table S0101: Age and Sex



What's the story, MysteryTown?

- MysteryTown's population is growing again. With both school enrollment increasing and its senior population increasing, will there be enough housing options for both families and seniors?
- MysteryTown's housing stock is predominantly single family. Should the town explore housing diversity that can allow seniors to downsize and young adults to move to/stay in the community?

MysteryTown: Canton, MA



www.mhp.net/datatown

Choose your community

Worcester

Home

II Population	
# Housing stock	
Jobs and Labor Force	
Other Topics	


DataTown

community info · one place

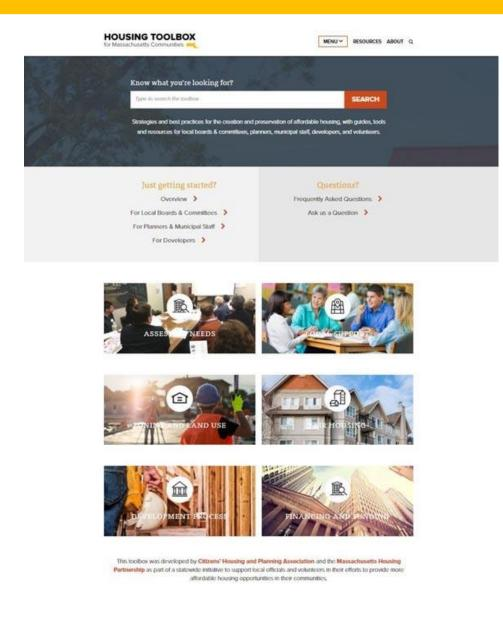
Welcome to DataTown, Massachusetts

A place to explore and learn about your community

There is a lot of great information out there, but have you ever tried to collect data about your city or town, only to find that you need to go to multiple sites and navigate a multitude of data types that don't quite make sense for Massachusetts? Even if you can find the data you need, do you find yourself spending too much time organizing and visualizing that data?



www.HousingToolbox.org



- Assessing needs
- Local tools (NEW)
- Local support
- Zoning and land use
- Fair housing
- Housing development process
- Financing and funding
- Case studies & best practices (NEW)
- Resources



Questions and discussion

Callie Clark, Co-Director Center for Housing Data cclark@mhp.net

Lucas Munson, Data & Communications Analyst

Center for Housing Data Imunson@mhp.net

www.mhp.net/data @mhpdata



